

# KODIAK LANDS

6604 44 Street & 7202 44 Street Lloydminster, AB

**Jeff McCammon** 

Senior Associate 780 445 0026 jeff.mccammon@cwedm.com

**Doug Bauer** 

Senior Associate 780 991 6456 doug.bauer@cwedm.com

Cushman & Wakefield Edmonton is independently owned and operated / A Member of the Cushman & Wakefield Alliance. No warrantly or representation express or implied is made to the accuracy or completeness of the information contained herein, and same is submitted subject to errors, omissions, change of price, rental or other conditions, withdrawal without notice, and to any special listing conditions imposed by the property owner(s). As applicable, we make no representation as to the condition of the property for properties in question. November 7, 2022

**FOR SALE** LOT 3 ±47.69 Acres ±33.63 Acres 75 A VENUE

An exceptional opportunity to acquire an ±81.32 Acre development property fronting Hwy 16, located in the middle of Lloydminster's most prominent retail node.



# THE OPPORTUNITY

- Parcels are ±33.63 Acres and ±47.69 Acres
- Highway Corridor Commercial District (C2)
   Zoning & Direct Control Four (DC4)
- Located at the corner of Highway 16 (44th Street) and 75th Avenue
- Multiple traffic light controlled intersections provide access
- 75th Avenue is part of the City's planned major arterial ring road system and main access to the Northwest
- Close proximity to Industrial areas and Lloydminster airport
- Traffic counts in excess of 12,406
  Vehicles in a 6 hour window

- In excess of a kilometre of frontage onto 44th street/hwy 16
- Nearby developments consist of highway retail
- Access secure
- \$18,300,000 (\$225 per Acre)

# PROPERTY DETAILS

#### **MUNICIPAL ADDRESS**

6602 44 Street & 7202 44 Street Lloydminster, AB

#### **LEGAL DESCRIPTION**

Lot 2, Block 21, Plan 1820025, Lot 3, Block 21, Plan 1820026

#### ZONING

Highway Corridor Commercial (C2) Front/South (DC4) Direct Control

#### **NEIGHBORHOOD**

Lloydminster

#### LOT AREA

- ±1.32 Acres
- ±33.63 Acres & 47.69 Acres



KODIAK LANDS (Click Here)

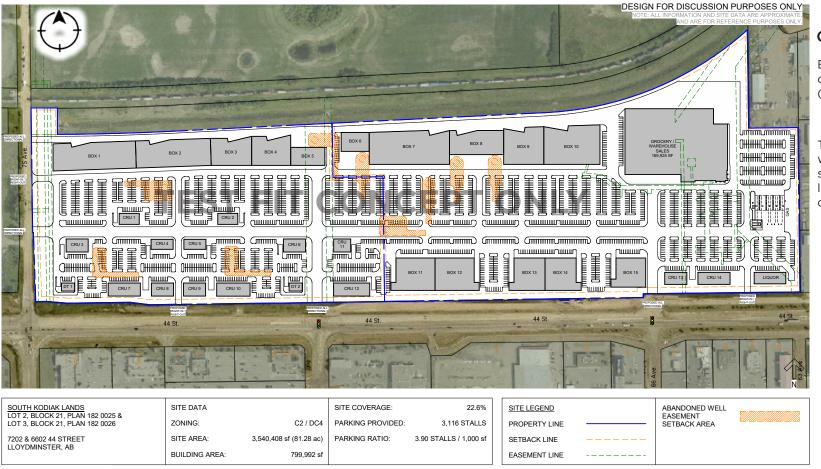




# AREA Reitman/ LOT 3 ±47.69 Acres LOT 2 ±33.63 Acres Yopen 💠

#### SITE

# RENDERINGS



<sup>\*</sup>Conceptual plans are subject to change and have not been approved by the Approving Authority. Approval of future development is subject to the approval of a Neighborhood Structure Plan (NSP) in accordance with Policy 610-02 as amended from time to time

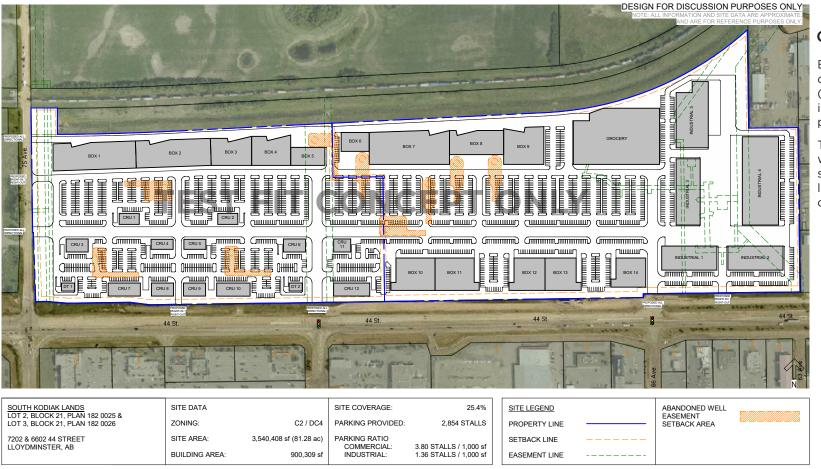
#### **OPTION 1**

Big box retail and commercial retail units (CRU.

Test fit concept plans were completed to show set back to well locations and potential density.

### **LAND**

# USE CONCEPT



<sup>\*</sup>Conceptual plans are subject to change and have not been approved by the Approving Authority. Approval of future development is subject to the approval of a Neighborhood Structure Plan (NSP) in accordance with Policy 610-02 as amended from time to time

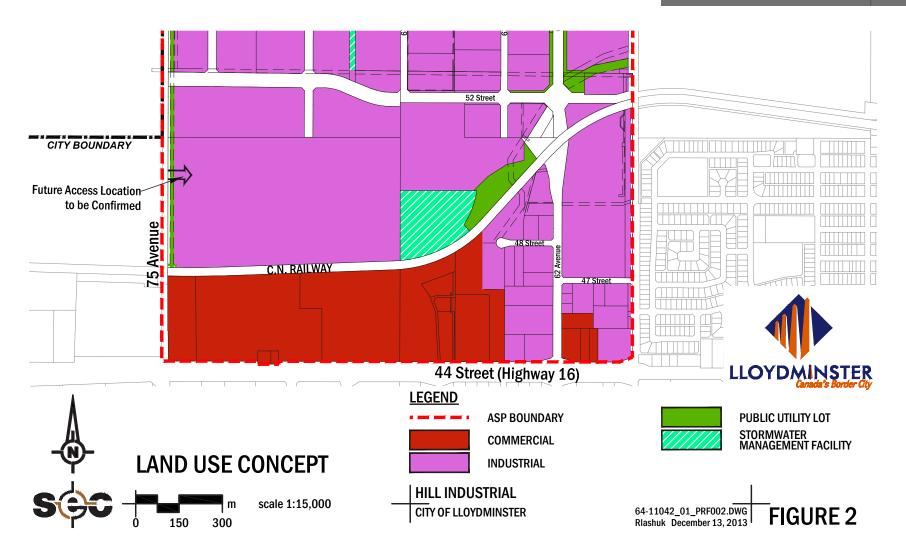
#### **OPTION 2**

Big box retail with commercial retail units (CRU) and showroom industrial along east portion of site.

Test fit concept plans were completed to show set back to well locations and potential density.

# **LAND**

# USE CONCEPT







Jeff McCammon
Senior Associate
780 445 0026
jeff.mccammon@cwedm.com

**Doug Bauer**Senior Associate
780 991 6456
doug.bauer@cwedm.com